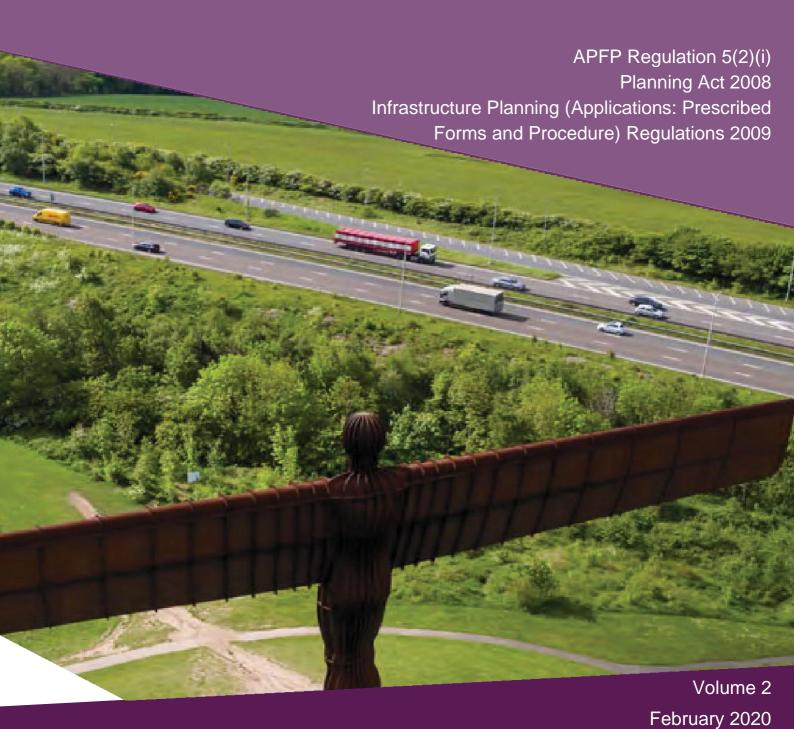


A1 Birtley to Coal House

Scheme Number: TR010031

2.2 Land Plan





Infrastructure Planning

Planning Act 2008

The Infrastructure Planning (Applications: Prescribed Forms and Procedure - APFP) Regulations 2009

The A1 Birtley to Coal House

Development Consent Order 20[xx]

LAND PLAN

Regulation Reference:	APFP Regulation 5(2)(i)
Planning Inspectorate Scheme Reference	TR010031
Application Document Reference	TR010031/APP/2.2
Author:	A1 Birtley to Coal House Project Team, Highways England

Version	Date	Status of Version
Rev 2	20/02/2020	For Examination Deadline 2



CONTENTS

2	SCHEDULE OF PLANS INCLUDED IN THIS APPLICATION DOCUMENT	5
1.1	Purpose of this Document	.4
1	INTRODUCTION	.4



1 INTRODUCTION

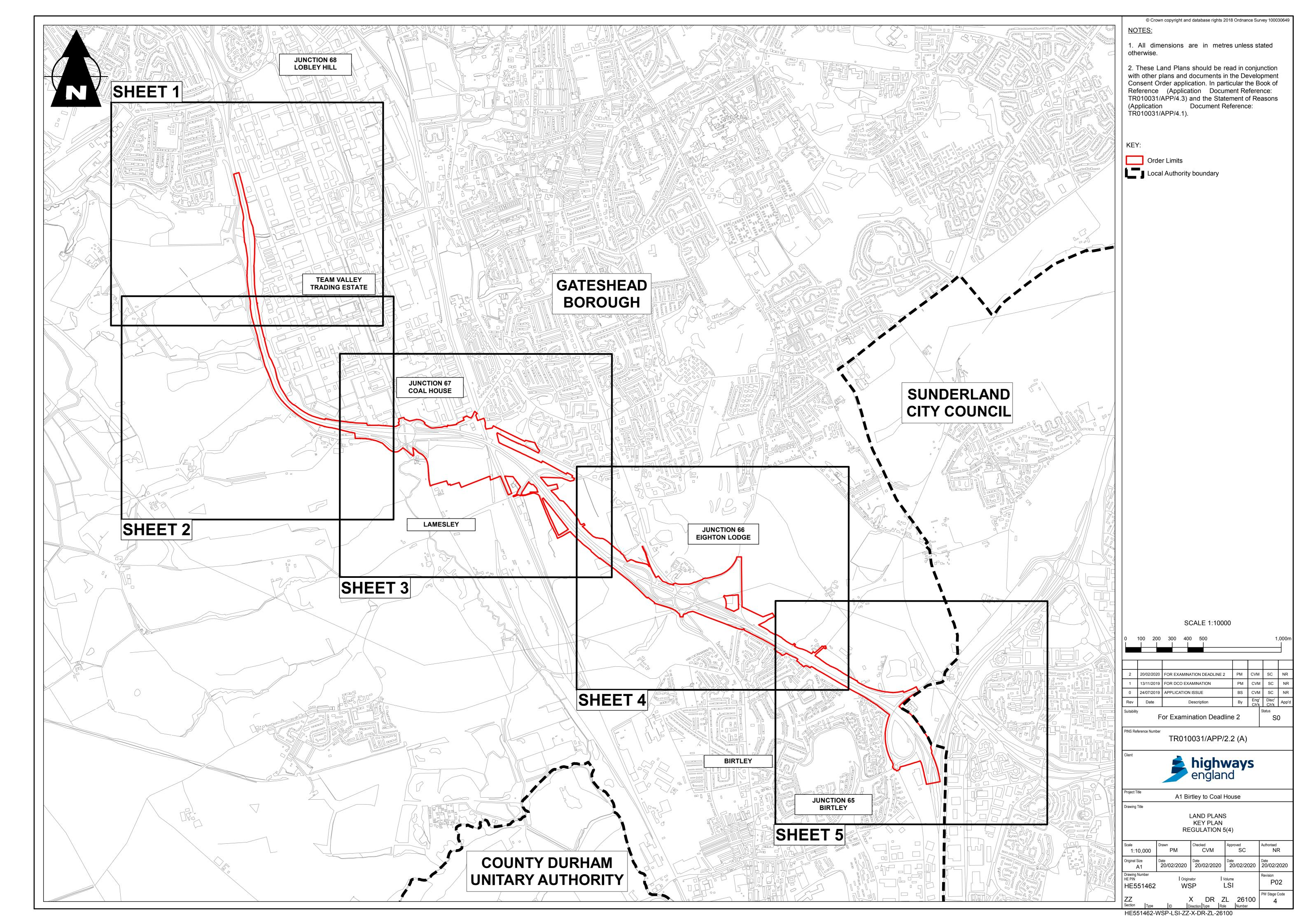
1.1 Purpose of this Document

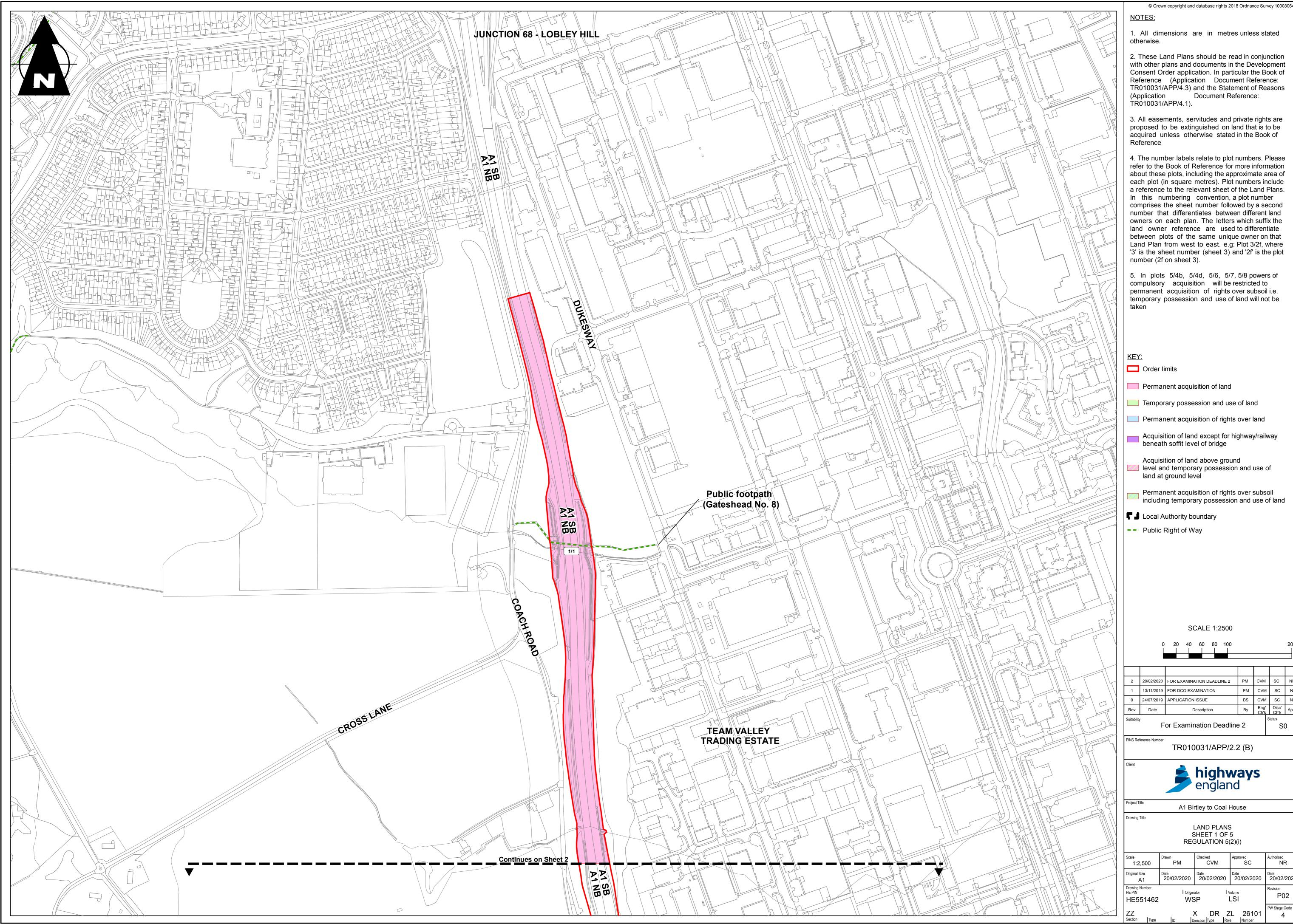
- 1.1.1 This Land Plan (this "Plan") relates to an application made by Highways England (the "Applicant") to the Planning Inspectorate (the "Inspectorate") under the Planning Act 2008 (the "2008 Act") for a Development Consent Order (DCO). If made, the DCO would grant consent for the Applicant to undertake the A1 Birtley to Coal House (the "Scheme"). A detailed description of the Scheme can be found in **Chapter 2** of the Environmental Statement (ES) (**Application Document Reference: TR010031/APP/6.1**).
- 1.1.2 This Plan comprises part of the suite of Application documentation and is included in the Application in compliance with Regulation 5(2)(i), of the Infrastructure Planning (Applications: Prescribed Forms and Procedure) Regulations 2009 (the "2009 Regulations"), which requires:
 - "5(2)(i) a land plan identifying:-
 - (i) the land required for, or affected by, the proposed development;
 - (ii) where applicable, any land over which it is proposed to exercise powers of compulsory acquisition or any right to use land;
 - (iii) any land in relation to which it is proposed to extinguish easements, servitudes and other private rights; and
 - (iv) where the land includes special category land and replacement land, that special category and replacement land."
- 1.1.3 This Plan is also being submitted under Regulation 5(4) of the 2009 Regulations which states:
 - "Where a plan comprises three or more separate sheets a key plan must be provided showing the relationship between the different sheets."
- 1.1.4 As this Plan is part of the Application documentation, it should be read alongside and is informed by the other Application documents. In particular, the Plan should be read alongside Schedule 1 of the draft DCO (Application Document Reference: TR010031/APP/3.1) and the Book of Reference (Application Document Reference: TR010031/APP/4.3).



2 SCHEDULE OF PLANS INCLUDED IN THIS APPLICATION DOCUMENT

Document Title	Document Number	Revision
		ı
Land Plan - Regulation 5(2)(i) & 5(4) - Key Plan	TR010031/APP/2.2(A)	Rev 2
Land Plan - Regulation 5(2)(i) - Sheet 1 of 5	TR010031/APP/2.2(B)	Rev 2
Land Plan - Regulation 5(2)(i) - Sheet 2 of 5	TR010031/APP/2.2(C)	Rev 2
Land Plan - Regulation 5(2)(i) - Sheet 3 of 5	TR010031/APP/2.2(D)	Rev 2
Land Plan - Regulation 5(2)(i) - Sheet 4 of 5	TR010031/APP/2.2(E)	Rev 2
Land Plan - Regulation 5(2)(i) - Sheet 5 of 5	TR010031/APP/2.2(F)	Rev 2





© Crown copyright and database rights 2018 Ordnance Survey 100030649

Date 20/02/2020 Date 20/02/2020 Date 20/02/2020 20/02/2020 20/02/2020

HE551462-WSP-LSI-ZZ-X-DR-ZL-26101

